201200602

1000133 FEB 24 ₽

ORDER RECORDED UNDER CODE OF VIRGINIA SECTION 45.1-361.26

INSTRUMENT PREPARED BY VIRGINIA GAS AND OIL BOARD

VIRGINIA:

BEFORE THE VIRGINIA GAS AND OIL BOARD

APPLICANT:	EQT Production Company)	VIRGINIA GAS AND OIL BOARD
RELIEF SOUGHT:	Re-POOLING OF INTERESTS IN A 320 ACRE SQUARE HORIZONTAL DRILLING UNIT DESCRIBED IN EXHIBIT A HERETO AND SERVED BY WELL NO. VH-539922 (herein "Subject Drilling Unit") PURSUANT TO VA. CODE §§ 45.1-361.20) AND 45.1-361.21, FOR THE PRODUCTION) OF GAS OTHER THAN COALBED METHANE GAS FROM SUBJECT FORMATIONS (herein) Referred to as "Conventional Gas" or) "Gas"); and DESIGNATE THE APPLICANT) AS THE UNIT OPERATOR FOR THE SUBJECT) HORIZONTAL DRILLING UNIT	DOCKET NO. VGOB-08/07/15-2278-01
LEGAL DESCRIPTIO	N:	

DRILLING UNIT SERVED BY WELL NUMBERED VH-539922 TO BE DRILLED IN THE LOCATION DEPICTED ON EXHIBIT A HERETO Jimmy E. Slemp 79.21 Acre Tract Pound QUADRANGLE Gladeville MAGISTERIAL DISTRICT WISE COUNTY, VIRGINIA (the "Subject Lands" are more particularly described on Exhibit A attached hereto

TAX MAP IDENTIFICATION NUMBERS:

and made a part hereof)

TAX MAP IDENTIFICATION NUMBERS FOR ALL PARCELS AFFECTED BY THIS ORDER ARE SHOWN ON EXHIBIT (S) B-3 WHICH IS/ARE ATTACHED TO AND A PART OF THIS ORDER.

REPORT OF THE BOARD

FINDINGS AND ORDER

1. <u>Hearing Date and Place</u>: This matter came on for hearing before the Virginia Gas and Oil Board (hereafter "Board") at 9:00 a.m. on **January 25, 2011**, Conference Center at the Russell County Facility, Lebanon, Virginia.

2. <u>Appearances</u>: James E. Kaiser of Wilhoit and Kaiser, appeared for the Applicant; and Sharon B. Pigeon, Assistant Attorney General, was present to advise the Board.

Jurisdiction and Notice: Pursuant to Va. Code § 45.1-361.1 et seq., 3. the Board finds that it has jurisdiction over the subject matter. Based upon the evidence presented by Applicant, the Board also finds that the Applicant has (1) exercised due diligence in conducting a meaningful search of reasonably available sources to determine the identity and whereabouts of each gas and oil owner, coal owner, or mineral owner having an interest in Subject Drilling Unit underlying and comprised of Subject Lands; (2) has represented to the Board that it has given notice to those parties (hereafter sometimes "person(s)" whether referring to individuals, corporations, partnerships, associations, companies, businesses, trusts, joint ventures or other legal entities) entitled by Va. Code § 45.1-361.19 to notice of the Application filed herein; and (3) that the persons set forth in their Application and Notice of Hearing have been identified by Applicant through its due diligence as Owners or Claimants of Conventional Gas interests underlying Subject Drilling Unit, including those set out in Exhibit B-3 who have not heretofore leased, sold or voluntarily agreed with the Applicant to pool their Gas interests in Subject Drilling Unit. Conflicting Gas Owners/Claimants in Subject Drilling Unit are listed on Exhibit E. Further, the Board has caused notice of this hearing to be published as required by Va. Code § 45.1-361.19.B. Whereupon, the Board hereby finds that the notices given herein satisfy all statutory requirements, Board rule requirements and the minimum standards of due process.

4. Amendments: Revised Exhibits.

5. Dismissals: NONE.

6. <u>Relief Requested</u>: Applicant requests (1) that pursuant to Va. Code § 45.1-361.20, the Board establish Subject Provisional Horizontal Drilling Unit to be served by Well VH-539922; and (2) that pursuant to Va. Code § 45.1-361.21, the Board re-pool the rights, interests and estates in and to the Conventional Gas of the known and unknown persons listed in the attached **Exhibit B-3**, and that of their known and unknown heirs, executors, administrators, devisees, trustees, assigns and successors, both immediate and remote, for the drilling and operation, including production, of Conventional Gas from the Subject Provisional Horizontal Drilling Unit established for Subject Formations underlying and comprised of the Subject Lands, (hereafter sometimes collectively identified and referred to as "Well Development and/or Operation in the Subject Provisional Horizontal Drilling Unit"); and, (3) that the Board designate <u>EQT</u> **Production Company** as Unit Operator.

7. <u>Relief Granted</u>: The requested relief in this cause shall be and hereby is granted.

7.1 The Board hereby: (1) establishes Subject Provisional Horizontal Drilling Unit pursuant to Va. Code § 45.1-361.20; (2) pursuant to Va. Code § 45.1-361.21.C.3, EQT Production Company (hereafter "Unit Operator") is designated as the Operator authorized to drill and operate Well No. VH-539922 in the Subject Provisional Horizontal Drilling Unit at the location depicted on the plat attached hereto as Exhibit A to produce Conventional Gas from Subject Formations, subject to the permit provisions contained in § 45.1-361.27 et seq., Code of Virginia, 1950 as amended, to § 4 VAC 25-150 et seq., Gas and Oil Regulations and to § 4 VAC 25-160 et seq., Virginia Gas and Oil Board Regulations, all as amended from time to time; and (3) the rights, interests and estates in and to the Conventional Gas in Subject

000135 FEB 24 ₽

Provisional Horizontal Drilling Unit including those of the known and unknown persons listed on **Exhibit B-3**, attached hereto and made a part hereof, and their known and unknown heirs, executors, administrators, devisees, trustees, assigns and successors, both immediate and remote, be and hereby are pooled in the Subject Formations in the Subject Drilling Unit underlying and comprised of the Subject Lands. There are no applicable field rules and the unit is subject to statewide spacing requirements of Va. Code § 45.1-361.17.

8. Election and Election Period: In the event any Gas owner named in the Application and Notice of Hearing has not heretofore reached a voluntary agreement to share in the operation of the well to be located in Subject Drilling Unit at a rate of payment mutually agreed to by said Gas owner and the Operator, then, such person may elect one of the options set forth in Paragraph 9 below and must give written notice of his election of the option selected under Paragraph 9 herein to the designated Unit Operator at the address shown below within thirty (30) days from the date of receipt of a copy of this Order. A timely election shall be deemed to have been made if, on or before the last day of said 30-day period, such electing person has delivered his written election to the designated Unit Operator at the address shown below or has duly postmarked and placed his written election in first class United States mail, postage prepaid, addressed to the Unit Operator at the address shown below.

9. Election Options:

9.1 Option 1 - To Participate In The Development and Operation of the Drilling Unit: Any Gas Owner or Claimant named in Exhibit B-3 who has not reached a voluntary agreement with the Operator may elect to participate in the Well Development and Operation on the Subject Drilling Unit (hereafter "Participating Operator") by agreeing to pay the estimate of such Participating Operator's proportionate part of the actual and reasonable costs, including a reasonable supervision fee, of the Well Development and Operation, as more particularly set forth in Virginia Gas and Oil Board Regulation 4 VAC 25-160-100 (herein "Completed for Production Costs"). Further, a Participating Operator agrees to pay the estimate of such Participating Operator's proportionate part of the Estimated, Completed-for-Production Costs as set forth below to the Unit Operator within forty-five (45) days from the later of the date of mailing or the date of recording of this Order. The estimated Completion-for-Production Costs for the Subject Provisional Horizontal Drilling Unit are as follows:

Estimated, Completed-for-Production Costs: \$1,547,225.00

Any gas owner and/or claimants named in **Exhibit B-3**, who elect this option (Option 1) understand and agree that their initial payment under this option is for their proportionate share of the Applicant's estimate of actual costs and expenses. It is also understood by all persons electing this option that they are agreeing to pay their proportionate share of the actual costs and expenses as determined by the operator named in this Board Order.

A Participating Operator's proportionate cost hereunder shall be the result obtained by multiplying the Participating Operators' "Percent of Unit" times the Completed-for-Production Cost set forth above. Provided, however, that in the event a Participating Operator elects

to participate and fails or refuses to pay the estimate of his proportionate part of the Completed-for-Production Cost as set forth above, all within the time set forth herein and in the manner prescribed in Paragraph 8 of this Order, then such Participating Operator shall be deemed to have elected not to participate and to have elected compensation in lieu of participation pursuant to Paragraph 9.2 herein.

9.2 Option 2 - To Receive A Cash Bonus Consideration: In lieu of participating in the Well Development and Operation of Subject Drilling Unit under Paragraph 9.1 above, any Gas Owner or Claimant named in Exhibit B-3 in the unit who has not reached a voluntary agreement with the Operator may elect to accept a cash bonus consideration of \$5.00 per net mineral acre owned by such person, commencing upon entry of this Order and continuing annually until commencement of production from Subject Drilling Unit, and thereafter a royalty of 1/8th of 8/8ths [twelve and one-half percent (12.5%)] of the net proceeds received by the Unit Operator for the sale of the Gas produced from any Well Development and Operation covered by this Order multiplied by the Gas owner's percentage Interest Within Unit as set forth in the Application and Notice of Hearing (for purposes of this Order, net proceeds shall be actual proceeds received less postproduction costs incurred downstream of the wellhead, including, but not limited to, gathering, compression, treating, transportation and marketing costs, whether performed by Unit Operator or a third person) as fair, reasonable and equitable compensation to be paid to said Gas owner. The initial cash bonus shall become due and owing when so elected and shall be tendered, paid or escrowed within one hundred twenty (120) days of recording of this Order. Thereafter, annual cash bonuses, if any, shall become due and owing on each anniversary of the date of recording of this order in the event production from Subject Drilling Unit has not theretofore commenced, and once due, shall be tendered, paid or escrowed within sixty (60) days of said anniversary date. Once the initial cash bonus and the annual cash bonuses, if any, are so paid or escrowed, said payment(s) shall be satisfaction in full for the right, interests, and claims of such electing Gas owner in and to the Gas produced from Subject Formation in the Subject Lands, except, however, for the 1/8th royalties due hereunder.

Subject to a final legal determination of ownership, the election made under this Paragraph 9.2, when so made, shall be satisfaction in full for the right, interests, and claims of such electing person in any Well Development and Operation covered hereby and such electing person shall be deemed to and hereby does lease and assign its right, interests, and claims in and to the Gas produced from Subject Formation in the Subject Drilling Unit to the Applicant.

9.3. Option 3 - To Share In The Development And Operation As A Non-Participating Person On A Carried Basis And To Receive Consideration In Lieu Of Cash: In lieu of participating in the Well Development and Operation of Subject Drilling Unit under Paragraph 9.1 above and in lieu of receiving a cash bonus consideration under Paragraph 9.2 above, any Gas Owner or

Claimant named in Exhibit B-3 hereto who does not reach a voluntary agreement with the Operator may elect to share in the Well Development and Operation of Subject Drilling Unit on a carried basis (as a "Carried Well Operator"] so that the proportionate part of the Completed-for-Production Costs hereby allocable to such Carried Well Operator's interest is charged against such Carried Well Operator's share of production from Subject Drilling Unit. Such Carried Well Operator's rights, interests, and claims in and to the Gas in Subject Drilling Unit shall be deemed and hereby are assigned to the Unit Operator until the proceeds from the sale of such Carried Well Operator's share of production from Subject Drilling Unit (exclusive of any royalty, excess or overriding royalty, or other non-operating or non cost-bearing burden reserved in any lease, assignment thereof or agreement relating thereto covering such interest) equals three hundred percent (300%) for a leased interest or two hundred percent (200%) for an unleased interest (whichever is applicable) of such Carried Well Operator's share of the Completed-for-Production Costs allocable to the interest of such Carried Well Operator. Any Gas Owner and/or Claimant named in Exhibit B-3 who elects this option (Option 3) understands and agrees that Completed-for-Production Costs are the Operator's actual costs for well development and operation. When the Unit Operator recoups and recovers from such Carried Well Operator's assigned interest the amounts provided for above, then, the assigned interest of such Carried Well Operator shall automatically revert back to such Carried Well Operator, and from and after such reversion, such Carried Well Operator shall be treated as if it had participated initially under Paragraph 9.1 above; and thereafter, such participating person shall be charged with and shall pay his proportionate part of all further costs of such well development.

Subject to a final legal determination of ownership, the election made under this Paragraph 9.3, when so made, shall be satisfaction in full for the right, interests, and claims of such electing person in any well development and operation covered hereby and such electing person shall be deemed to have and hereby does assign his right, interests, and claims in and to the Gas produced from Subject Formation in the Subject Drilling Unit to the Unit Operator for the period of time during which his interest is carried as above provided prior to its reversion back to such electing person.

10. Failure to Properly Elect: In the event a person named in Exhibit B-3 hereto does not reach a voluntary agreement with the Applicant and fails to do so within the time, in the manner, and in accordance with the terms of this Order one of the alternatives set forth in Paragraph 9 above for which his interest qualifies, then such person shall be deemed to have elected not to participate in the proposed Well Development and Operation in Subject Drilling Unit and shall be deemed, subject to any final legal determination of ownership, to have elected to accept as satisfaction in full for such person's right, interests, and claims in and to the Gas the consideration provided in Paragraph 9.2 above for which its interest qualifies and shall be deemed to have leased and/or assigned his right, interests, and claims in and to Gas in the Subject Drilling Unit to the Unit Operator. Persons who fail to properly elect shall be deemed to have accepted the compensation and terms

000138 FEB 24 2

set forth herein at Paragraph 9.2 in satisfaction in full for the right, interests, and claims of such person in and to the Gas produced from Subject Formation underlying Subject Lands.

Default By Participating Person: In the event a person named in 11. Exhibit B-3 elects to participate under Paragraph 9.1, but fails or refuses to pay, to secure the payment or to make an arrangement with the Unit Operator for the payment of such person's proportionate part of the Estimated Completed-for-Production costs as set forth herein, all within the time and in the manner as prescribed in this Order, then such person shall be deemed to have withdrawn his election to participate and shall be deemed to have elected to accept as satisfaction in full for such person's right, interests, and claims in and to the Gas the consideration provided in Paragraph 9.2 above for which his interest qualifies depending on the excess burdens attached to such interest. Whereupon, any cash bonus consideration due as a result of such deemed election shall be tendered, paid or escrowed by Unit Operator within one hundred twenty (120) days after the last day on which such defaulting person under this Order should have paid his proportionate part of such cost or should have made satisfactory arrangements for the payment thereof. When such cash bonus consideration is paid or escrowed, it shall be satisfaction in full for the right, interests, and claims of such person in and to the Gas underlying Subject Drilling Unit in the Subject Lands covered hereby, except, however, for any 1/8th royalties which would become due pursuant to Paragraph 9.2 hereof.

12. Assignment of Interest: In the event a person named in Exhibit B-3 is unable to reach a voluntary agreement to share in the Well Development and Operation contemplated by this Order at a rate of payment agreed to mutually by said Owner or Claimant and the Applicant, and said person elects or fails to elect to do other than participate under Paragraph 9.1 above in the Well Development and Operation in Subject Drilling Unit, then such person shall be deemed to have and shall have assigned unto Applicant such person's right, interests, and claims in and to said well, in Subject Formations in Subject Drilling Unit, and other share in and to Gas production to which such person may be entitled by reason of any election or deemed election hereunder in accordance with the provisions of this Order governing said elections.

13. <u>Unit Operator (or Operator)</u>: Equitable Production Company shall be and hereby is designated as Unit Operator authorized to drill and operate Well No. VH-539922 in Subject Formations in Subject Drilling Unit, all subject to the permit provisions contained in Va. Code § 45.1-361.27 et seq., §§ 4 VAC 25-150 et seq., Gas and Oil Regulations and §§ 4 VAC 25-160 et seq., Virginia Gas and Oil Board Regulations, all as amended from time to time, and all elections required by this Order shall be communicated to Unit Operator in writing at the address shown below:

EQT Production Company P.O. Box 23536 Pittsburgh, PA 15222 Attn: Kristie Shannon and/or Alma Tolman

14. <u>Commencement of Operations</u>: Unit Operator shall commence or cause to commence operations for the drilling of the well covered hereby within seven hundred and thirty (730) days from the date of this Order and shall prosecute the same with due diligence. If Unit Operator shall not have so commenced and/or prosecuted, then this Order shall terminate, except for any cash sums becoming payable hereunder; otherwise, unless sooner terminated by

Order of the Board, this Order shall expire at 12:00 P.M. on the date on which the well covered by this Order is permanently abandoned and plugged. However, in the event an appeal is taken from this Order, then the time between the filing of the Petition for Appeal and the final Order of the Circuit Court shall be excluded in calculating the two-year period referenced herein.

15. Operator's Lien: Unit Operator, in addition to the other rights afforded hereunder, shall have a lien and a right of set off on the Gas estates, rights, and interests owned by any person subject hereto who elects to participate under Paragraph 9.1 in the Subject Drilling Unit to the extent that costs incurred in the drilling or operation on the Subject Drilling Unit are a charge against such person's interest. Such liens and right of set off shall be separable as to each separate person and shall remain liens until the Unit Operator drilling or operating the well covered hereby has been paid the full amounts due under the terms of this Order.

16. Escrow Provisions:

The Applicant represented to the Board that there **are** unknown or unlocatable claimants in Subject Drilling Unit whose payments are subject to the provisions of Paragraph 16.1 hereof in **Tract(s)** <u>19 & 26</u> of the Subject Drilling Unit; and, the Unit Operator has represented to the Board that there **are no** conflicting claimants in **Tract(s)** <u>0</u> of the Subject Drilling Unit whose payments are subject to the provisions of Paragraph 16.2 hereof. Therefore, by this Order, the Escrow Agent named herein or any successor named by the Board, **is** required to establish an interest-bearing escrow account for **Tract(s)** <u>19 & 26</u> of the Subject Drilling Unit (herein "Escrow Account"), and to receive and account to the Board pursuant to its agreement for the escrowed funds hereafter described in Paragraphs 16.1 and 16.2:

First Bank & Trust Company Trust Division P.O. Box 3860 Kingsport, TN 37664 Attn: Debbie Davis

- 16.1 Escrow Provisions for Unknown or Unlocatable Persons: If any payment of bonus, royalty payment or other payment due and owing cannot be made because the person entitled thereto cannot be located or is unknown, then such cash bonus, royalty payment or other payment shall not be commingled with any funds of the Unit Operator and shall, pursuant to Va. Code § 45.1-361.21.D, be deposited by the Operator into the Escrow Account, commencing within one hundred twenty (120) days of recording of this Order, and continuing thereafter on a monthly basis with each deposit to be made by a date which is no later than sixty (60) days after the last day of the month being reported and/or for which funds are subject to deposit. Such funds shall be held for the exclusive use of, and sole benefit of the person entitled thereto until such funds can be paid to such person(s) or until the Escrow Agent relinquishes such funds as required by law or pursuant to order of the Board in accordance with Va. Code § 45.1-361.21.D.
- 16.2 <u>Escrow Provisions For Conflicting Claimants</u>: If any payment of bonus, royalty payment, proceeds in excess of ongoing operational expenses, or other payment due and owing under this Order cannot be made because the person entitled thereto cannot be made certain due

000140 FEB 24 ₽

to conflicting claims of ownership and/or a defect or cloud on the title, then such cash bonus, royalty payment, proceeds in excess of ongoing operational expenses, or other payment, together with Participating Operator's Proportionate Costs paid to Unit Operator pursuant to Paragraph 9.1 hereof, if any, (1) shall not be commingled with any funds of the Unit Operator; and (2) shall, pursuant to Va. Code §§ 45.1-361.22.A.2, 45.1-361.22.A.3 and 45.1-361.22.A.4, be deposited by the Operator into the Escrow Account within one hundred twenty (120) days of recording of this Order, and continuing thereafter on a monthly basis with each deposit to be made by a date which is no later than sixty (60) days after the last day of the month being reported and/or for which funds are subject to deposit. Such funds shall be held for the exclusive use of, and sole benefit of, the person entitled thereto until such funds can be paid to such person(s) or until the Escrow Agent relinquishes such funds as required by law or pursuant to Order of the Board.

- 17. Special Findings: The Board specifically and specially finds:
- 17.1. Applicant is **EQT Production Company**. Applicant is duly authorized and qualified to transact business in the Commonwealth of Virginia;
- 17.2. Applicant **EQT Production Company** is an operator in the Commonwealth of Virginia, and has satisfied the Board's requirements for operations in Virginia;
- 17.3. Applicant EQT Production Company claims ownership of Gas leases on 83.94842857% percent of Subject Drilling Unit and the right to explore for, develop and produce Gas from same;
- 17.4. Applicant has proposed the drilling of Well VH-539922 to a depth of 8562 feet including lateral on the Subject Provisional Horizontal Drilling Unit at the location depicted in Exhibit A to develop the pool of Gas in Subject Formations, and to complete and operate Well VH-539922 for the purpose of producing Conventional Gas.
- 17.5 The estimated production of the life of the proposed Well VH-539922 is 946 MMCF.
- 17.6 With this Application, notice was provided to everyone claiming an ownership interest relative to the production of conventional gas in the Subject Drilling Unit. Set forth in **Exhibit B-3**, is the name and last known address of each Owner or Claimant identified by the Applicant as Gas owners in Subject Drilling Unit who has not, in writing, leased to the Applicant or the Unit Operator or agreed to voluntarily pool his interests in Subject Drilling Unit for its development. Gas interests unleased to the Operator and listed in **Exhibit B-3** represent **16.05157143**% percent of Subject Drilling Unit;
- 17.7 Applicant's evidence established that the fair, reasonable and equitable compensation to be paid to any person in lieu of the right to participate in the Wells are those options provided in Paragraph 9 above;
- 17.8 The Subject Drilling Unit does not constitute an unreasonable or arbitrary exercise of Applicant's right to explore for or produce Gas;

17.9 The relief requested and granted is just and reasonable, is supported by substantial evidence and will afford each person listed and named in **Exhibit B-3** hereto the opportunity to recover or receive, without unnecessary expense, such person's just and fair share of the production from Subject Drilling Unit. The granting of the Application and relief requested therein will ensure to the extent possible the greatest ultimate recovery of Conventional Gas, prevent or assist in preventing the various types of waste prohibited by statute and protect or assist in protecting the correlative rights of all persons in the subject common sources of supply in the Subject Lands. Therefore, the Board is entering an Order granting the relief herein set forth.

18. <u>Mailing Of Order And Filing Of Affidavit</u>: Applicant or its Attorney shall file an affidavit with the Secretary of the Board within sixty (60) days after the date of recording of this Order stating that a true and correct copy of said Order was mailed within seven (7) days from the date of its receipt by the Unit Operator to each Respondent named in **Exhibit B-3** pooled by this Order and whose address is known.

19. <u>Availability of Unit Records</u>: The Director shall provide all persons not subject to a lease with reasonable access to all records for Subject Drilling Unit which are submitted by the Unit Operator to said Director and/or his Inspector(s).

20. <u>Conclusion</u>: Therefore, the requested relief and all terms and provisions set forth above be and hereby are granted and IT IS SO ORDERED.

21. <u>Appeals</u>: Appeals of this Order are governed by the provisions of Va. Code Ann. § 45.1-361.9 which provides that any order or decision of the Board may be appealed to the appropriate circuit court.

22. Effective Date: This Order shall be effective as of the date of the Board's approval of this Application, which is set forth at Paragraph 1 above.

DONE AND EXECUTED this 24 day of majority of the Virginia Gas and Oil Board. , 2012, by a an

Chairman, Bradley C. Lambert

DONE AND PERFORMED this 29^{th} day of <u>Javuny</u>, 2012, by Order of the Board.

Rick Cooper

Principal Executive to the Staff, Virginia Gas and Oil Board

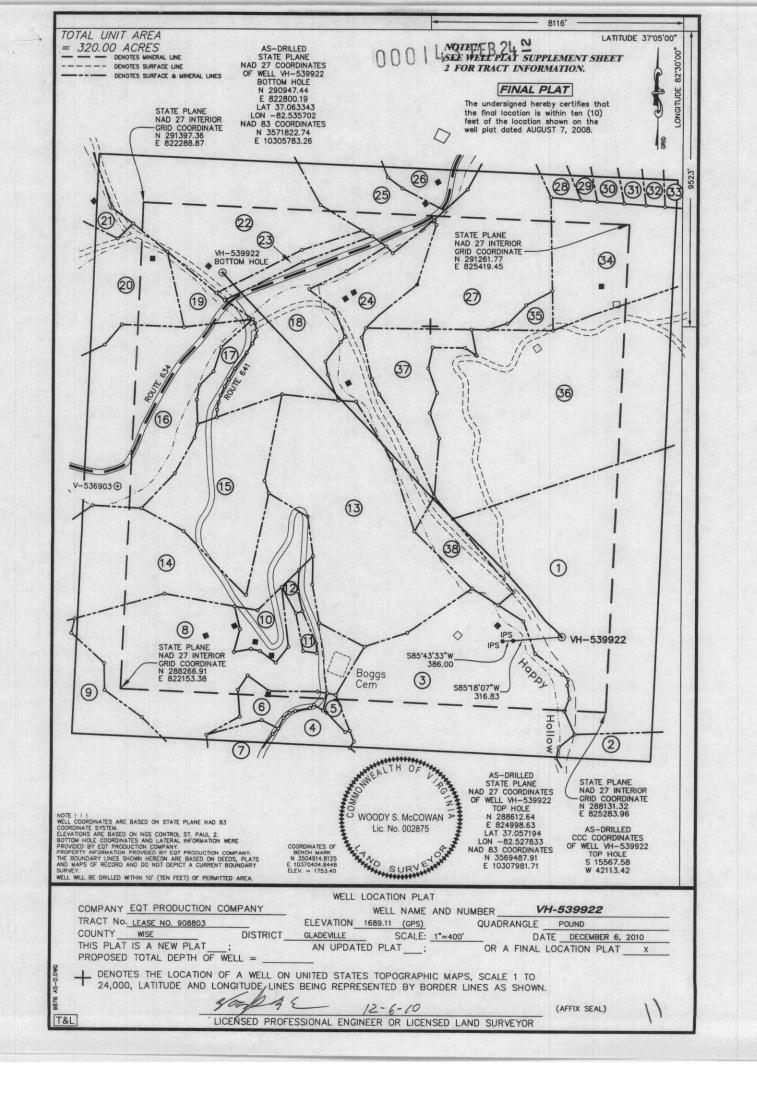
STATE OF VIRGINIA COUNTY OF RUSSELL

Acknowledged on this 21th day of and , 2012, personally before me a notary public in and for the Commonwealth of Virginia, appeared Bradley C. Lambert, being duly sworn did depose and say that he is Chairman of the Virginia Gas and Oil Board, and appeared Rick Cooper, being duly sworn did depose and say that he is Principal Executive to the Staff of the Virginia Gas and Oil Board that they executed the same and were authorized to do so.

Diane Davis, Notary Public 174394

My commission expires: September 30,2013





1 LEASE No. 908803 JIMMY E. SLEMP - Surface, Gas 79.21 ACRES 79.21 ACRES Lease No. 904576 / WI-92 HARVEY VANOVER 316.569 ACRES ACIN, LLC - Coal, Oil GAS 34.24 AC - 10.70% 2 Lease No. 909089 BILLY DINGUS - Surface, Gas 49.47 ACRES Lease No. 904576 / W-83 ALEX RUSSELL 98.191 ACRES ACIN, LLC - Coal, Oil GAS 2.15 AC - 0.67% 3 Lease No. 909167 CHARLES D. RINER -36.00 ACRES Surface, Gas Lease No. 906889 / TC-45 W. S. HAMILTON 36.25 ACRES DICKENSON-RUSSELL COAL COMPANY, LLC/ALPHA LAND & RESERVES, LLC/ACIN, LLC/WBRD, LLC - Coal GAS 25.99 AC. - 8.12% (4) Lease No. 909105 BELINDA & ROGER DINGUS - Surface, Oil, Gas 8.127 ACRES LEASE No. 906B89 / TC-44 A.J. STALLARD 147.00 ACRES DICKENSON-RUSSELL COAL COMPANY, LLC/ALPHA LAND & RESERVES, LLC/ACIN, LLC/WBRD, LLC - Coal GAS 2.13 AC - 0.67% 5 Lease No. 909252 JASON P. MILLER - Surface, Oil, Gas 0.31 ACRES LEASE NO. 906889 / TC-44 A.J. STALLARD 147.00 ACRES DICKENSON-RUSSELL COAL COMPANY, LLC/ALPHA LAND & RESERVES, LLC/ACIN, LLC/WBRD, LLC - Coal GAS 0.31 AC - 0.10% (6 Lease No. 909099 GRACE DINGUS - Surface, Oil, Gas 6.663 ACRES LEASE No. 906889 / TC-44 A.J. STALLARD 147.00 ACRES DICKENSON-RUSSELL COAL COMPANY, LLC/ALPHA LAND & RESERVES, LLC/ACIN, LLC/WBRD, LLC - Coal GAS 2.45 AC - 0.76% (7 Lease No. 909090 ROXANNA J. & ROBERT A. OWENS - Surface, Oil, Gas 2.22 ACRES LAZE ACKES LEASE NO. 906889 / TC-44 A.J. STALLARD 147.00 ACRES DICKENSON-RUSSELL COAL COMPANY, LLC/ALPHA LAND & RESERVES, LLC/ACIN, LLC/WBRD, LLC - Cooll GAS 1.03 AC - 0.32% THOMPSON & LITTON 312 Clintwood Main Street Suite 201 P.O. Box 1869 Clintwood, Virginia 24228

8 LEASE No. 906889 / TC-44 A.J. STALLARD 147.00 ACRES DICKENSON-RUSSELL COAL COMPANY, LLC/ALPHA LAND & RESERVES, LLC/ACIN, LLC/WBRD, LLC - Coal Lease No. 909216 ROBERT CECIL & ELIZABETH HOBACK - Surface, Oil, Gas 23.48 ACRES GAS 22.81 AC - 7.13%

(9)

LEASE No. 906889 / TC-44 A.J. STALLARD 147.00 ACRES 147.00 ACRES DICKENSON-RUSSELL COAL COMPANY, LLC/ALPHA LAND & RESERVES, LLC/ACIN, LLC/WBRD, LLC - Coal LEASE No. 904576 / WI-296 A.J. STALLARD 106.00 ACRES ACIN, LLC - OII, Gas HEARTWOOD FORESTLAND FUND V, LP - Surface GAS 3.77 AC - 1.18%

(10)

LEASE No. 906889 / TC-44 A.J. STALLARD 147.00 ACRES DICKENSON-RUSSELL COAL COMPANY, LLC/ALPHA LAND & RESERVES, LLC/ACIN, LLC/WBRD, LLC - Coal LEASE No. 915029 RUSTY & GEORGIANA STROUTH - Surface, Oil, Gas 2.02 ACRES GAS 2.33 AC - 0.73%

(11)

LEASE No. 906889 / TC-44 A.J. STALLARD 147.00 ACRES DICKENSON-RUSSELL COAL COMPANY, LLC/ALPHA LAND & RESERVES, LLC/ACIN, LLC/WBRD, LLC - Coal Lease No. 909164 ROBERT ALLEN & TERRY GENTRY - Surface, Oil, Gas 0.45 ACRES GAS 0.44 AC - 0.14%

(12)Lease No. 909163 ROBERT & PEGGY GENTRY - Surface, Oil, Gas 0.29 ACRES LEASE No. 906889 / TC-44 A.J. STALLARD 147.00 ACRES DICKENSON-RUSSELL COAL COMPANY, LLC/ALPHA LAND & RESERVES, LLC/ACIN, LLC/WBRD, LLC - Coal GAS 0.41 AC - 0.13%

(13)UNLEASED UNLEASED W. N. BEVINS HEIRS & BILLY JOE BEVINS HEIRS - Surface, Oil, Gas 46.00 ACRES LEASE No. 904576 / WI-16 ABRAHAM MASTERS 44.233 ACRES ACIN, LLC - Coal GAS 26.70 AC - 8.34%

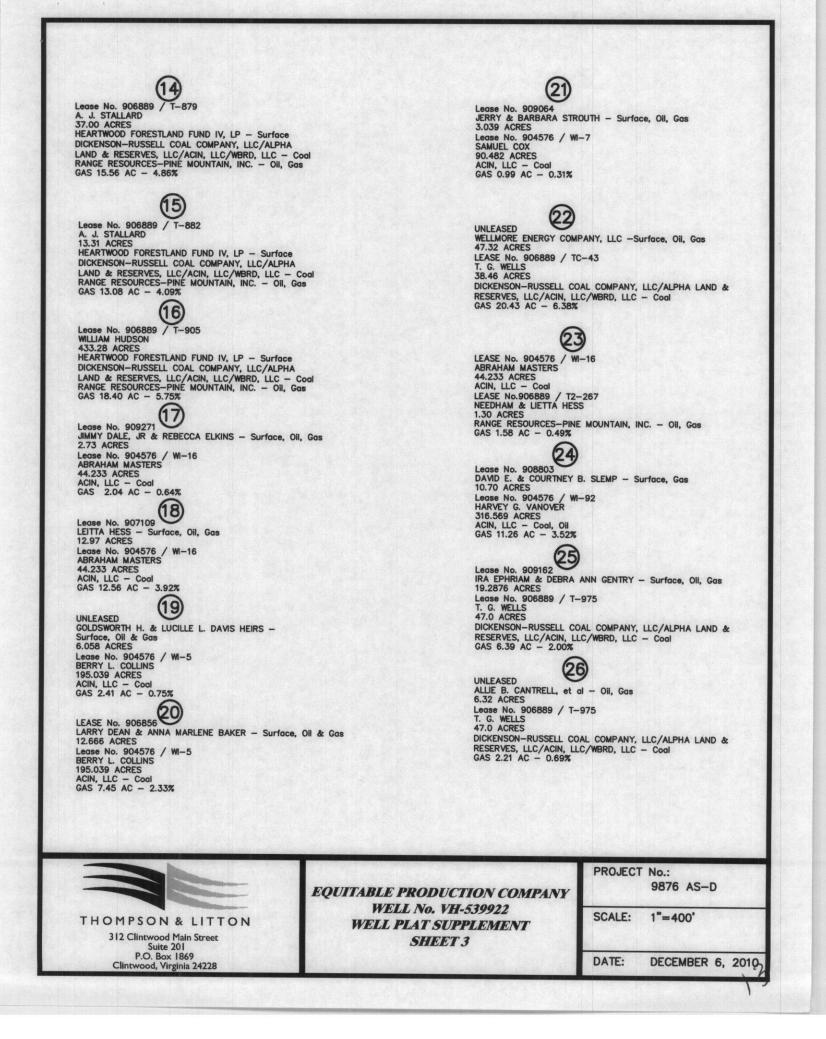
EQUITABLE PRODUCTION COMPANY WELL No. VH-539922 WELL PLAT SUPPLEMENT SHEET 2

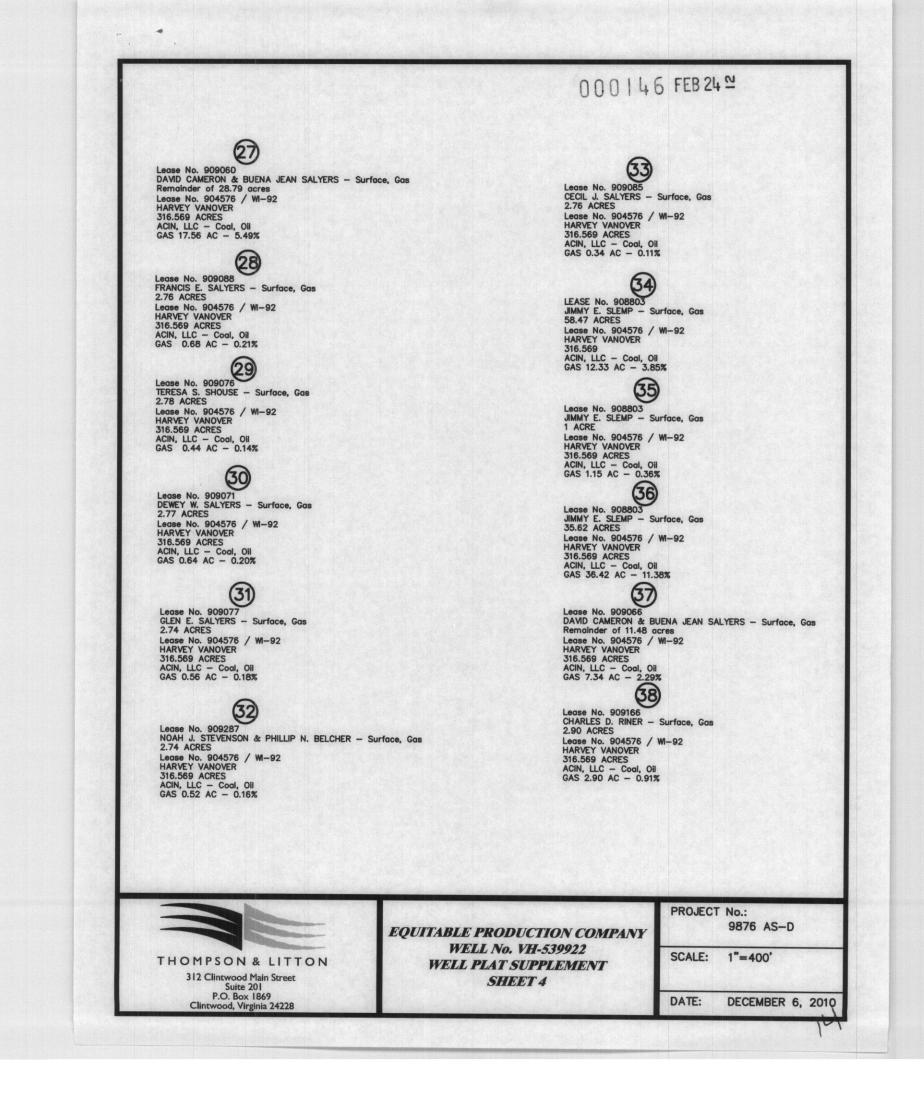
PROJECT No .: 9876 AS-D

SCALE: 1"=400'

DECEMBER 6, 2010 DATE:

V





15

EXHIBIT "B" VH-539922 1/24/2011

TRACT	LESSOR	LEASE STATUS	<u>INTEREST</u> <u>WITHIN</u> <u>UNIT</u>	GROSS ACREAGE IN UNIT
	Gas Estate Only			
1	Jimmy E. Slemp and Maxine A. Slemp, h/w P.O. Box 1531 Pound, VA 24279 Tax I.D. 3983	Leased 908803	10.70000000%	34.24000000
2	Billy E. Dingus 8777 Boggs Hill Road Wise, VA 24293 Tax I.D. 9716	Leased 909089	0.67000000%	2.15000000
3	Charles D. Riner 100 Anchor Point Blountville, TN 37617 Tax I.D. 2286	Leased 909167	8.12000000%	25.99000000
4	Belinda Dingus and Roger Dingus, Sr., w/h 8774 Boggs Hill Road Wise, VA 24293 Tax I.D. 33817	Leased 909105	0.67000000%	2.13000000
5	Jason P. Miller 8818 Boggs Hill Road Wise, VA 24293 Tax I.D. 40375	Leased 909252	0.10000000%	0.31000000
6	Grace Dingus 8819 Boggs Hill Road Wise, VA 24293 Tax I.D. 2685	Leased 909099	0.76000000%	2.45000000
7	Roxanna J. Owens and Robert A. Owens, w/h 8815 Boggs Hill Road Wise, VA 24293 Tax I.D. 39762	Leased 909090	0.32000000%	1.03000000
8	Robert Cecil Hoback & Elizabeth Hoback, h/w P.O. Box 519 Coeburn, VA 24230-0519 Tax I.D. 2322	Leased 909216	7.13000000%	22.81000000
9	ACIN, LLC Attn: John Mooney P.O. Box 2827 Huntington, WV 25727 Tax I.D. 19429	Leased 904576 WI-296	1.18000000%	3.77000000
		Page 1 of 8		
				The shall be the

EXHIBIT "B" VH-539922

000148 FEB 24 ≌

, le

1/24/2011

TRACT	LESSOR	LEASE STATUS	<u>INTEREST</u> <u>WITHIN</u> <u>UNIT</u>	GROSS ACREAGE IN UNIT
10	Rusty Strouth and Georgiana Strouth, h/w 8917 Boggs Hill Road Wise, VA 24293 Tax I.D. 2381	Leased 915029	0.73000000%	2.33000000
11	Robert Allen Gentry and Terry M. Gentry, h/w P.O. Box 3051 Wise, VA 24293 Tax I.D. 2953	Leased 909164	0.14000000%	0.44000000
12	Robert E. Gentry and Peggy Gentry, h/w 8847 Boggs Hill Road Wise, VA 24293 Tax I.D. 2957	Leased 909163	0.13000000%	0.41000000
13	lda Jewell Bevins, widow 10612 Old Norton Coeburn Rd. Coeburn, VA 24230	Unleased Life Estate	4.17000000%	13.35000000
	Miles Franks, widower 13620 Herald Road Coeburn, VA 24230	Unleased Remainderman		
	Louellen Payne and Rex Payne, w/h 229 9th Street Norton, VA 24273	Unleased Remainderman		
	Jewell Worley and Wayne Worley, w/h P.O. Box 1527 Wise, VA 24293	Unleased	0.69500000%	2.22500000
	Paula DuVal and John DuVal, w/h P.O. Box 149 Coeburn, VA 24230	Unleased	0.69500000%	2.22500000
	Rhonda Greear 10612 Old Norton Coeburn Road Coeburn, VA 24230	Unleased	0.69500000%	2.22500000
	Melissa Bevins 10612 Old Norton Coeburn Road Coeburn, VA 24230	Unleased	0.69500000%	2.22500000

Page 2 of 8

EXHIBIT "B" VH-539922

000149 FEB24≌

1/24/2011

INTEREST GROSS ACREAGE LEASE WITHIN TRACT UNIT IN UNIT LESSOR STATUS 2.22500000 Sue Mullins and 0.69500000% Unleased Steven Mullins, w/h 208 10th Street Norton, VA 24273 Nancy Wheatley and Wayne Wheatley, w/h 0.69500000% 2.22500000 Unleased 10623 Arbor Road Wise, VA 24293 14 Range Resources-Pine Mountain, Inc. 4.86000000% 15.56000000 Leased Attn: Jerry Grantham 906889 P.O. Box 2136 T-879 Abingdon, VA 24212 Tax I.D. 39596 13.08000000 15 Range Resources-Pine Mountain, Inc. 4.09000000% Leased Attn: Jerry Grantham 906889 P.O. Box 2136 T-882 Abingdon, VA 24212 Tax I.D. 39528 16 Range Resources-Pine Mountain, Inc. 5.75000000% 18.40000000 Leased Attn: Jerry Grantham 906889 P.O. Box 2136 T-905 Abingdon, VA 24212 Tax I.D. 39670 2.04000000 17 Jimmy Dale Elkins and Leased 0.64000000% Rebecca Elkins, h/w 909271 9027 Boggs Hill Road Wise, VA 24293 Tax I.D. # 37455 Leitta Hess, married 18 3.92000000% 12.56000000 Leased 907109 sole & separate property 9026-B Boggs Hill Road Pound, VA 24279 Tax I.D. 2287 19 Godsworth H. Davis and Unleased 0.75000000% 2.41000000 Lucille L. Davis, H/W Unknown/Unlocatable Larry Dean Baker and 20 Leased 2.33000000% 7.45000000 Anna Marlene Baker, h/w 906856 9145 Orby Cantrell Hwy. Pound, VA 24279

Page 3 of 8

Tax I.D. 35173

EXHIBIT "B" VH-539922

1/24/2011

000150 FEB 24 ≌

4

21 Jerry Strouth and Barbara Strouth, h/w 10151 Colline Hollow Road Pound, VA 24279 Tax I.D. 4128 Sussed 909064 0.3100000% 0.9900000 22 Weilmore Energy Co., LLC Attr: Bill Fuller P.O. Box 438 Big Rock, VA 24603 Tax I.D. 3782 Unleased 6.3800000% 20.43000000 23 Range Resources-Pine Mountain, Inc. Attr: Jerry Grantham P.O. Box 2136 Leased 006889 T2-267 0.4900000% 1.58000000 24 David E. Slemp and Countrey B. Slemp, h/w P.O. Box 2136 Sussed 0.99903 3.5200000% 11.2600000 25 Ira Ephraim Gentry and Debra Ann Gentry, h/w 10413B Birchfield Road Pound, VA 24279 Tax 1.D. 34946 Leased 909162 2.0000000% 6.39000000 26 Allie Baker Cantrell et al No tax assessment Unleased 0.19714286% 0.63142857 25 Ira Ephraim Gentry and Debra Ann Gentry, h/w 10413B Birchfield Road Pound, VA 24279 Leased 2.0000000% 0.63142857 26 Allie Baker Cantrell et al No tax assessment Unleased 0.19714286% 0.02630952 27 Davids Ferry, NC 28460-0694 989977 0.00821429% 0.02630952 2969977 Do00821429% 0.02630952 996977 0.00821429% 0.02630952 28600 Hickory, TN 37138-1708 989977 0.0	TRACT	LESSOR	LEASE STATUS	<u>INTEREST</u> <u>WITHIN</u> <u>UNIT</u>	GROSS ACREAGE IN UNIT
Atr.: Bill Fuller P.O. Box 458 Big Rock, VA 24603 Tax I.D. 3782 23 Range Resources-Pine Mountain, Inc. Leased 0.49000000% 1.58000000 Attr.: Jerry Grantham 905889 T2-267 0.900000% 1.58000000 Attr.: Jerry Grantham 905889 T2-267 0.900000% 11.26000000 24 David E. Slemp and Leased 3.52000000% 11.26000000 24 David E. Slemp and Leased 3.52000000% 11.26000000 25 tra Ephraim Gentry and Leased 2.0000000% 6.3900000 25 tra Ephraim Gentry and Leased 2.0000000% 6.3900000 26 Allie Baker Cantrell et al 909162 0.000000% 6.3900000 26 Allie Baker Cantrell et al No tax assessment 909162 0.63142857 26 Allie Baker Cantrell et al No tax assessment 0.00821429% 0.02630952 27 Joyce Sells Conklin and Unleased 0.19714286% 0.02630952 27 Obs 684 210 Derby Downs Drive Sneeds Ferry, NC 28460-0884 0.00821429% 0.02630952	21	Barbara Strouth, h/w 10151 Collins Hollow Road Pound, VA 24279		0.31000000%	0.99000000
Attn: Jerry Grantham 906889 P.O. Box 2136 T2-267 Abingdon, VA 24212 T2-267 Tax I.D. 39051 11.26000000 24 David E. Slemp and Leased Courtney B. Slemp, h/w 909903 3.52000000% P.O. Box 1612 Pound, VA 24279 Tax I.D. 3982 2.0000000% 6.39000000 25 Ira Ephraim Gentry and Leased 2.0000000% 6.39000000 Debra Ann Gentry, h/w 909162 2.0000000% 6.39000000 10413B Birchfield Road 909162 2.0000000% 6.39000000 Pound, VA 24279 Tax I.D. 34346 0.19714286% 0.63142857 Z6 Allie Baker Cantrell et al No tax assessment 0.00821428% 0.02630952 Joyce Sells Conklin and Unleased 0.19714286% 0.63142857 Walter W. Conklin, Jr., w/h P.O. Box 684 210 Derby Downs Drive 986977 0.00821429% 0.02630952 309 Wolfe Street P.O. Box 156 986977 0.00821429% 0.02630952 Joseph L. Patterson, wdwr Leased 900821429% 0.02630952 S70 Gl	22	Attn: Bill Fuller P.O. Box 458 Big Rock, VA 24603	Unleased	6.38000000%	20.43000000
Courtney B. Siemp, h/w P.O. Box 1612 Pound, VA 24279 Tax 1.D. 398290990325Ira Ephraim Gentry and Debra Ann Gentry, h/w 10413B Birchfield Road Pound, VA 24279 Tax 1.D. 34346Leased 9091622.0000000%6.3900000026Allie Baker Cantrell et al No tax assessmentUnleased0.19714286%0.63142857Joyce Sells Conklin and Walter W. Conklin, Jr., w/h P.O. Box 664 210 Derby Downs Drive Sneads Ferry, NC 28460-0684Unleased0.19714286%0.63142857Charles J. Cassity, Jr. 339 Wolfe Street P.O. Box 156 Gate City, VA 24251Leased 9869770.00821429%0.02630952Joseph L. Patterson, wdwr 570 Gien Echo Drive 570 Gien Echo Drive 5	23	Attn: Jerry Grantham P.O. Box 2136 Abingdon, VA 24212	906889	0.49000000%	1.58000000
Debra Ann Gentry, h/w90916210413B Birchfield Road Pound, VA 24279 Tax 1.D. 3434690916226Allie Baker Cantrell et al No tax assessment	24	Courtney B. Slemp, h/w P.O. Box 1612 Pound, VA 24279		3.52000000%	11.26000000
No tax assessmentJoyce Sells Conklin and Walter W. Conklin, Jr., w/h P.O. Box 684 210 Derby Downs Drive Sneads Ferry, NC 28460-0684Unleased0.19714286%0.63142857Charles J. Cassity, Jr. 339 Wolfe Street P.O. Box 156 	25	Debra Ann Gentry, h/w 10413B Birchfield Road Pound, VA 24279		2.00000000%	6.39000000
Walter W. Conklin, Jr., w/h P.O. Box 684 210 Derby Downs Drive Sneads Ferry, NC 28460-0684Leased 9869770.00821429% 0.00821429%0.02630952Charles J. Cassity, Jr. 339 Wolfe Street 	26				
339 Wolfe Street986977P.O. Box 156986977Gate City, VA 24251986977Joseph L. Patterson, wdwrLeased570 Glen Echo Drive986977Old Hickory, TN 37138-1708UnleasedTeresa Arlen GodseyUnleased159 Low Water LaneNickelsville, VA 24271		Walter W. Conklin, Jr., w/h P.O. Box 684 210 Derby Downs Drive	Unleased	0.19714286%	0.63142857
570 Glen Echo Drive986977Old Hickory, TN 37138-1708986977Teresa Arlen GodseyUnleased159 Low Water Lane0.00821429%Nickelsville, VA 242710.02630952		339 Wolfe Street P.O. Box 156		0.00821429%	0.02630952
159 Low Water Lane Nickelsville, VA 24271		570 Glen Echo Drive	· · · · · · · · · · · · · · · · · · ·	0.00821429%	0.02630952
Page 4 of 8		159 Low Water Lane Nickelsville, VA 24271		0.00821429%	0.02630952
		Pa	age 4 of 8		

10,

EXHIBIT "B" VH-539922 1/24/2011

TRACT	LESSOR	LEASE STATUS	INTEREST WITHIN UNIT	GROSS ACREAGE IN UNIT
	Charles Robert Godsey, Jr. & Carolyn N. Godsey, h/w 6691 Big Moccasin Road Nickelsville, VA 24271	Unleased	0.00821429%	0.02630952
	Deborah Joann English 17080 Harbor Point Dr. Unit 1213 Fort Myers, FL 33908	Unleased	0.00821429%	0.02630952
	Michael David Stallard & Sara J. Stallard, h/w P.O. Box 833 Gate City, VA 24251	Unleased	0.00821429%	0.02630952
	Anna M. Stallard, widow 202 Meadow Lark St. Weber City, VA 24290	Unleased	0.01642857%	0.05261905
	Raleigh D. Stallard and Eloise M. Stallard, h/w 137 Serene Hill Drive Gate City, VA 24251	Unleased	0.01642857%	0.05261905
	Dwight D. Ratliff, widower 1477 Los Robles Avenue St. Augustine, FL 32084-6266	Unleased	0.01642857%	0.05261905
	Julia Long Heirs Unknown / Unlocatable	Unleased	0.09857143%	0.31571429
	Leroy Marcus Fulton & Jean w. Fulton, h/w 604 Landmark Place San Marcos, CA 92069	Unleased	0.09857143%	0.31571429
	Joseph Baker Heirs Unknown / Unlocatable	Unleased	0.03285714%	0.10523810
	Katherine Baker Stecker Heir: (Chas. A. Stecker, Jr. only)			
	Charles Albert Stecker, Jr. & Jane Bryant Stecker, h/w 305 Poplar Street NW Norton, VA 24273	Leased 986977	0.03285714%	0.10523810
	Bettie T. Baker, widow 9017 Wood Sorrel Drive Richmond, VA 23229	Unleased	0.01095238%	0.03507937

Page 5 of 8

000152 FEB24≌

EXHIBIT "B" VH-539922 1/24/2011

INTEREST GROSS LEASE WITHIN ACREAGE TRACT LESSOR **STATUS** UNIT IN UNIT Carolyn Bottger and Unleased 0.01095238% 0.03507937 John Bottger, w/h 206 Panorama Drive Richmond, VA 23229 Cynthia Baker, single Unleased 0.03507937 0.01095238% 2128 North 14th Court Hollywood, FL 33020 Etta Baker, widow Leased 0.01971429% 0.06314286 551 Bethel Road 986977 Nickelsville, VA 24271 Ida B. Baker, widow Unleased 0.01971429% 0.06314286 499 Seneker Lane Blountville, TN 37617 Loretta Baker Stallard Heir: Leslie M. Stallard only Leslie M. Stallard and Unleased 0.01971429% 0.06314286 Katherine J. Stallard, h/w 528 Kallen Drive Kingsport, TN 37660 Joseph Richard Baker & Leased 0.01971429% 0.06314286 Rachel P. Baker, h/w 986977 237 Fairway Drive Blountville, TN 37617 Mildred Esther Baker Page Heir: Thomas H. Page, Jr. only Thomas H. Page, Jr. Leased 0.01971429% 0.06314286 widower 986977 7629 Big Moccasin Road Nickelsville, VA 24271 27 David Cameron Salyers & Leased 5.49000000% 17.56000000 Beulah Jean Salyers, h/w 909060 10441 Birchfield Road Pound, VA 24279 Tax I.D. 3973 28 Francis E. Salyers Leased 0.21000000% 0.68000000 10440 Birchfield Road 909088 Pound, VA 24279 Tax I.D. 37838 Page 6 of 8

EXHIBIT "B" VH-539922 1/24/2011

000153 FEB 24 ≌

N

TRACT	LESSOR	LEASE STATUS	<u>INTEREST</u> <u>WITHIN</u> <u>UNIT</u>	GROSS ACREAGE IN UNIT
29	Teresa S. Shouse P.O. Box 1443 Wise, VA 24293-1443 Tax I.D. 3881	Leased 909076	0.14000000%	0.44000000
30	Dewey W. Salyers 10504 Birchfield Road Pound, VA 24279 Tax I.D. 36294	Leased 909071	0.20000000%	0.64000000
31	Glen E. Salyers 1023 W. Doe Creek Road Liberty, KY 42539 Tax I.D. 36330	Leased 909077	0.18000000%	0.56000000
32	Noah Jordan Stevenson & Phillip Michael Belcher P.O. Box 8036 Wise, VA 24293 Tax I.D. 36359	Leased 909287	0.16000000%	0.52000000
33	Cecil J. Salyers 317 Omega Drive Lawrenceville, GA 30044 Tax I.D. 36332	Leased 909085	0.11000000%	0.34000000
34	Jimmy E. Slemp and Maxine A. Slemp, h/w P.O. Box 1531 Pound, VA 24279 Tax I.D. 3979	Leased 908803	3.85000000%	12.33000000
35	Jimmy E. Slemp and Maxine A. Slemp, h/w P.O. Box 1531 Pound, VA 24279 Tax I.D. 3981	Leased 908803	0.36000000%	1.15000000
36	Jimmy E. Slemp and Maxine A. Slemp, h/w P.O. Box 1531 Pound, VA 24279 Tax I.D. 3980	Leased 908803	11.38000000%	36.42000000
		Page 7 of 8		

000154 FEB24≌

00000

22

NITEDECT

EXHIBIT "B" VH-539922 1/24/2011

.

TRACT	LESSOR	LEASE STATUS	<u>INTEREST</u> <u>WITHIN</u> <u>UNIT</u>	<u>GROSS</u> <u>ACREAGE</u> <u>IN UNIT</u>
37	David Cameron Salyers & Buena Jean Salyers, h/w 10441 Birchfield Road Pound, VA 24279 Tax I.D. 31926	Leased 909066	2.29000000%	7.34000000
38	Charles D. Riner 100 Anchor Point Blountville, TN 37617 Tax I.D. 2285	Leased 909166	0.91000000%	2.90000000
	TOTAL GAS ESTATE		100.0000000%	320.00000000
	Percentage of Unit Leased Percentage of Unit Unleased		83.94842857% 16.05157143%	
	Acreage in Unit Leased Acreage in Unit Unleased			268.59728571 51.40271429

Page 8 of 8

EXHIBIT "B-3" VH-539922

TRACT

13

19

22

Gas Estate

Coeburn, VA 24230

Miles Franks, widower 13620 Herald Road

Coeburn, VA 24230

Louellen Payne and

LESSOR

Ida Jewell Bevins, widow 10612 Old Norton Coeburn Rd.

1/24/2011

000155 FEB 24 ≌

INTEREST GROSS LEASE WITHIN ACREAGE UNIT IN UNIT STATUS Unleased 4.17000000% 13.35000000 Life Estate

Unleased Remainderman

Unleased

Rex Payne, w/h 229 9th Street	Remainderman		
Norton, VA 24273			
Jewell Worley and Wayne Worley, w/h P.O. Box 1527	Unleased	0.69500000%	2.22500000
Wise, VA 24293			
Paula DuVal and	Unleased	0.69500000%	2.22500000
John DuVal, w/h			
P.O. Box 149			
Coeburn, VA 24230			
Rhonda Greear	Unleased	0.69500000%	2.22500000
10612 Old Norton Coeburn Road			
Coeburn, VA 24230			
Melissa Bevins	Unleased	0.69500000%	2.22500000
10612 Old Norton Coeburn Road			
Coeburn, VA 24230			
Sue Mullins and	Unleased	0.69500000%	2.22500000
Steven Mullins, w/h			
208 10th Street			
Norton, VA 24273			
Nancy Wheatley and	Unleased	0.69500000%	2.22500000
Wayne Wheatley, w/h			
10623 Arbor Road			
Wise, VA 24293			
Godsworth H. Davis and	Unleased	0.75000000%	2.41000000
Lucille L. Davis, H/W			
Unknown/Unlocatable			
Wellmore Energy Co., LLC	Unleased	6.38000000%	20.43000000
Attn: Bill Fuller			
P.O. Box 458			
Big Rock, VA 24603			
Tax I.D. 3782			

Page 1 of 3

23

EXHIBIT "B-3" VH-539922

000156 FEB 24 ≌

N

1/24/2011

<u>TRACT</u> 26	LESSOR Allie Baker Cantrell et al No tax assessment	LEASE STATUS	INTEREST WITHIN <u>UNIT</u>	GROSS ACREAGE <u>IN UNIT</u>
	Joyce Sells Conklin and Walter W. Conklin, Jr., w/h P.O. Box 684 210 Derby Downs Drive Sneads Ferry, NC 28460-0684	Unleased	0.19714286%	0.63142857
	Teresa Arlen Godsey 159 Low Water Lane Nickelsville, VA 24271	Unleased	0.00821429%	0.02630952
	Charles Robert Godsey, Jr. & Carolyn N. Godsey, h/w 6691 Big Moccasin Road Nickelsville, VA 24271	Unleased	0.00821429%	0.02630952
	Deborah Joann English 17080 Harbor Point Dr. Unit 1213 Fort Myers, FL 33908	Unleased	0.00821429%	0.02630952
	Michael David Stallard & Sara J. Stallard, h/w P.O. Box 833 Gate City, VA 24251	Unleased	0.00821429%	0.02630952
	Anna M. Stallard, widow 202 Meadow Lark St. Weber City, VA 24290	Unleased	0.01642857%	0.05261905
	Raleigh D. Stallard and Eloise M. Stallard, h/w 137 Serene Hill Drive Gate City, VA 24251	Unleased	0.01642857%	0.05261905
	Dwight D. Ratliff, widower 1477 Los Robles Avenue St. Augustine, FL 32084-6266	Unleased	0.01642857%	0.05261905
	Julia Long Heirs Unknown / Unlocatable	Unleased	0.09857143%	0.31571429

Page 2 of 3

EXHIBIT "B-3" VH-539922

000157 FEB 24 ≌

		1/24/2011		
			INTEREST	GROSS
		LEASE	WITHIN	ACREAGE
ACT	LESSOR	STATUS	UNIT	IN UNIT
1.	Maraua Fultan 9	Unleased	0.09857143%	0.31571429
Je 60	eroy Marcus Fulton & ean w. Fulton, h/w 04 Landmark Place	Unleased	0.09037143%	0.31371425
S	an Marcos, CA 92069			
	oseph Baker Heirs nknown / Unlocatable	Unleased	0.03285714%	0.10523810
	atherine Baker Stecker Heir:			
	Chas. A. Stecker, Jr. only)			
	ettie T. Baker, widow	Unleased	0.01095238%	0.03507937
	017 Wood Sorrel Drive ichmond, VA 23229			
	arolyn Bottger and	Unleased	0.01095238%	0.03507937
	ohn Bottger, w/h 06 Panorama Drive			
R	ichmond, VA 23229			
	ynthia Baker, single 128 North 14th Court	Unleased	0.01095238%	0.03507937
	oliywood, FL 33020			
	a B. Baker, widow	Unleased	0.01971429%	0.06314286
	99 Seneker Lane Iountville, TN 37617			
L	pretta Baker Stallard			
22.000 100 100	eir: eslie M. Stallard only			
Le	eslie M. Stallard and	Unleased	0.01971429%	0.06314286
	atherine J. Stallard, h/w 28 Kallen Drive			
K	ingsport, TN 37660			
	ildred Esther Baker age Heir:			
	homas H. Page, Jr. only			
Т	OTAL UNLEASED GAS		16.05157143%	51.40271429
			10.0010114070	
		Page 3 of 3		

N

EXHIBIT "E" VH-539922

1/24/2011

TRACT	LESSOR	LEASE STATUS		GROSS ACREAGE 5 <u>{INIUNIT</u> CI4 ≌	
	Gas Estate				
19	Godsworth H. Davis and Lucille L. Davis, H/W Unknown/Unlocatable	Unleased	0.75000000%	2.41000000	
26	Julia Long Heirs Unknown / Unlocatable	Unleased	0.09857143%	0.31571429	
	Joseph Baker Heirs Unknown / Unlocatable	Unleased	0.03285714%	0.10523810	
	TOTAL GAS ESTATE		0.88142857%	2.83095238	

INSTRUMENT #201200602 RECORDED IN THE CLERK'S OFFICE OF WISE COUNTY ON FEBRUARY 24, 2012 AT 02:59PM

J. JACK KENNEDY JR., CLERK RECORDED BY: ADH

24

Page 1 of 1

Hagy, Sharon (DMME)

From:	VITASHARE System [vitashare@vita.virginia.gov]
Sent:	Tuesday, March 06, 2012 12:38 PM
То:	Hagy, Sharon (DMME)
Subject:	New Transaction 9G158LY0RZE35UIY

Transaction details for Sharon Hagy(user shagy_1) _

Job Id: 9G158LY0RZE35UIY

Date: Tue, Mar 6, at 12:37

Transaction Details:

Acknowledge Security Policy: I understand that this system is not intended for sensitive data.

Recipient's Email example- <u>user1@virginia.gov</u>, <u>user2@virginia.gov</u>: <u>ATolman@eqt.com,gloria.clark@dmme.virginia.gov,KShannon@eqt.com,sep@wilhoitandkaiser.co</u>

m

Message - Describe file attachment: Please see the recorded order for docket 2278-01. Let me know if you are unable to download the file. Thank you, Sharon Notify me when the file is downloaded?: Yes Pin: 42571

Files:

2278-01_Re-Pooling.tif

View details here
<<u>http://vitashare.vita.virginia.gov/fcweb/viewJobLink.do?JOBIDX=9G158LY0RZE35UIY></u>

Total Estimated File Size: 579 KB Total Number of Files: 1 Estimated Upload Time: 00:02:00

BEFORE THE VIRGINIA GAS AND OIL BOARD

Applicant:	EQT Production Company)
Relief Sought:	Re-Pooling VH-539922	
Legal Description:	Jimmy E. Slemp 79.21 Acre Tract Pound Quadrangle Gladeville District Wise County, Virginia) Docket No.) VGOB-08/07/15-2278-01))
	(See Exhibit "A" For Specific Description))

APPLICATION

Parties: Applicant herein is EQT Production Company whose address for the purposes 1. hereof is 1710 Pennsylvania Ave., Charleston, West Virginia, 25328, Telephone: (304) 348-3800. The attorney for Applicant is James E. Kaiser, WILHOIT & KAISER, whose address is 220 Broad Street, Kingsport, Tennessee, 37660, Telephone: (423) 578-3838. The unleased entities or persons are listed on Exhibit B, attached hereto and made a party hereto. Set forth in Exhibit B is the name and last-known address of each owner of record identified by Applicant as having an interest in the oil and gas underlying the unit described in Exhibit A, attached hereto and made part hereof. Each of the unleased individuals named in Exhibit B is being made a party if living; if any such individual is deceased, then the unknown heirs, executors, administrators, devisees, trustees and assignees, both immediate and remote, of any such deceased individual are made parties herein. Each of the unleased entities listed in Exhibit B-3 that is a corporation is being made a party if such entity continues to have legal existence, and if any such corporation is dissolved, then the unknown successors, trustees, and assigns, both immediate and remote, of such dissolved corporation are made parties herein. Each of the unleased entities listed in Exhibit B-3 that is an unincorporated association is being made a party if such entity continues to have legal existence, and if any such unincorporated association is dissolved or otherwise not in existence, then the unknown successors, trustees and assigns, both immediate and remote, of such unincorporated association are made parties herein.

2. <u>Allegation of Facts:</u> Applicant is the owner of the right to develop and produce oil and gas from all formations, from the surface to total depth drilled underlying the lands described on Exhibit A attached hereto and made a part hereof and to appropriate the oil and gas produced therefrom.

Applicant has proposed a plan of development and operation of the Formations underlying the drilling unit involved herein (described and depicted on Exhibit A attached hereto and made a part hereof) and has proposed to commence such plan of development and operation of such unit by a well, designated as well number VH-539922, under such plan in the lands involved herein so as to produce oil and gas from the proposed unit.

(a)

(b) A Well work permit for well number VH-539922 is currently or is anticipated to be pending before the Department of Mines, Minerals and Energy.

- (c) Applicant has exercised due diligence to locate each of the oil and gas interest owners named herein at Exhibit B and has made a bona fide effort to reach an agreement with all unleased parties as to re-pooling their interest for the development and operation of the well involved herein. Simultaneously with the filing of this application, Applicant has provided notice to each of the unleased parties set forth in Exhibit B-3 pursuant to the provisions of § 45.1-361.19 of the Virginia Code Annotated. Applicant hereby notifies the Board that where the identity or location of any person is shown as "unknown" on Exhibit E, then Applicant is unable to provide such person with written notice of the application herein. The interest of all unleased persons in the Formations underlying the drilling unit for well number VH-539922, should be pooled for the development and operation thereof.
- (d) Applicant proposes to drill at the permitted location to an approximate depth of 8562 feet including lateral on the Subject Lands to test for oil and gas from the top of all Mississippian and Devonian Age formations, including, but not limited to: Ravencliff, Avis, Maxton, Little Lime, Big Lime, Weir Shale, Sunbury Shale, Berea, and Cleveland, known as the Roaring Fork Gas Field. Applicant estimates the cost for a well to said depth to be \$1,547,225.00 for a well completed for production. Exhibit C, attached hereto and made a part hereof, is Applicant's signed Detailed Well Estimate ("DWE") which shows the estimated cost of drilling, completing and equipping said well.
- (e) The estimated production over the life of the proposed well is 946 million cubic feet. These figures concerning estimated production and the amount of reserves are, however, estimates only that are not based upon actual production and should not be relied upon for any purpose.

3. <u>Legal Authority:</u> The relief sought by this Application is authorized by Virginia Code Annotated § 45.1-361.21 et seq. and § 4 VAC 25-160-70 et seq.

VERIFICATION The foregoing Application to the best of my knowledge, information and belief is true and correct. James E. Kaiser WILHOIT & KAISER

	Instrument Control Number	000132 FEB 24 ≌
	Commonwealth of Virgin Land Record Instruments Cover Sheet - Form A [ILS VLR Cover Sheet Agent 1.0.93]	INSTRUMENT #201200602 RECORDED IN THE CLERK'S OFFICE OF WISE COUNTY ON FEBRUARY 24, 2012 AT 02:59PM
T A X P E X E M	Instrument Type: [OTHER]	J. JACK KENNEDY JR. CLERK RECORDED BY: 4DH (Box for Deed Stamp Only)
P		First and Second Grantors
	Last Name I [Virginia Gas and Oil Bo][][[][irst Name Middle Name or Initial Suffix I[I[I[I[I[I[
	Last Name I	First and Second Grantees irst Name Middle Name or Initial Suffix
	[Wellmore Energy Co.,][[][11 11
	Grantee Address (Name) (Address 1) (Address 2)][][[EQT [P.O. Box 23536 [
	(City, State, Zip) Consideration [0.00] Exist	[Pittsburgh] [PA] [15222 ing Debt [0.00] Assumption Balance [0.00
	Prior Instr. Recorded at: City Cou Book [] Page Parcel Identification No (PIN) Tax Map Num. (if different than PIN) Short Property Description Current Property Address (Address 1)	[[3782 [Re-Pooling [
(Address 2) (City, State, Zip)		[[Big Rock] [VA] [24603
	Instrument Prepared By Recording Paid for By Return Recording To (Name) (Address 1) (Address 2) (City, State, Zip) Customer Case ID	[Virginia Gas & Oil Board [DMME [Sharon Hagy [DMME [P.O. 159 [Lebanon] [VA] [24266

and the second state of the