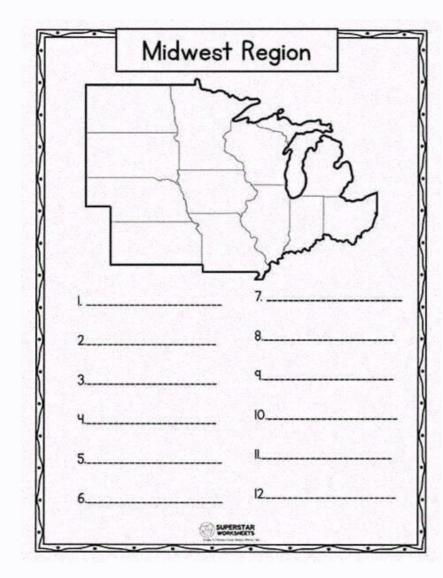


## Map of the us worksheet

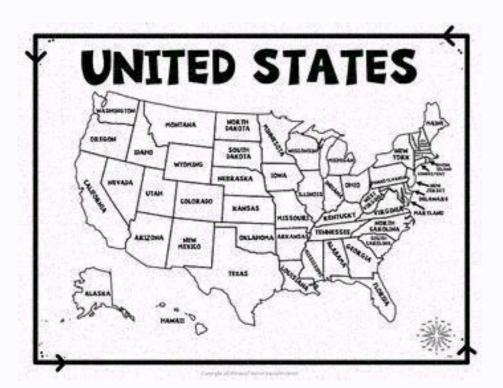
If you're assigning this to your students, copy the worksheet to your account and save. When creating an assignment, just select it as a template! Elevate Your Geography Worksheets Are you looking to make your lessons more captivating and interactive for students? Look no further! Storyboard That offers a comprehensive collection of US geography worksheets and world geography worksheets that will empower teachers like you to create visually compelling and engaging resources for all countries. From exploring the seven continents templates to mastering state capitals, our interactive tools and labeled maps will take your students on an exciting journey of learning and discovery. Interactive Geography Worksheets: Our interactive geography worksheets are carefully crafted to make learning a fun and immersive experience for students. Whether it's identifying state names on a map, practicing latitude and longitude, or learning about major cities, these dynamic resources provide an excellent platform to reinforce knowledge and promote critical thinking. Mastering US State Capitals: With a geography of the United States worksheet, students can master US fifty state capitals in an engaging and memorable way. Our visually appealing materials help students retain information better while enjoying the learning process. Labeled Maps for Easy Understanding: Navigating through geography concepts becomes a breeze with our labeled maps, including the map of the USA worksheet. These visual aids enable students to grasp the geography Quiz: Excite your students to grasp the geography Quiz: Excite your students with a US geography Quiz: Excite your students with a US geography Quiz: Excite your students with a US geography quiz using our ready-to-use templates.



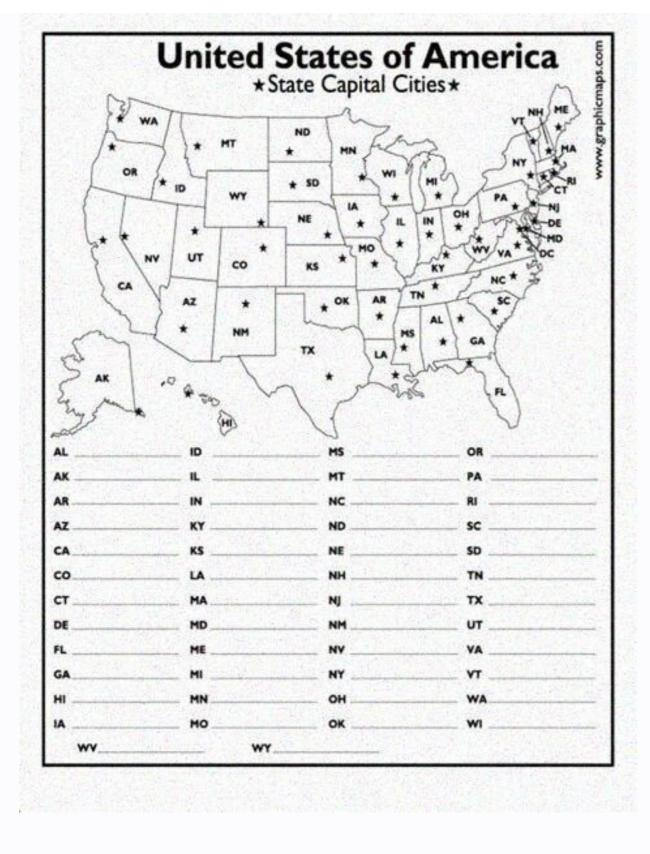
Interactive Geography Worksheets: Our interactive geography worksheets are carefully crafted to make learning a fun and immersive experience for students. Whether it's identifying state names on a map, practicing latitude and longitude, or learning about major cities, these dynamic resources provide an excellent platform to reinforce knowledge and promote critical thinking. Mastering US State Capitals: With a geography of the United States worksheet, students can master US fifty state capitals in an engaging and memorable way. Our visually appealing materials help students retain information better while enjoying the learning process. Labeled Maps for Easy Understanding: Navigating through geography concepts becomes a breeze with our labeled maps, including the map of the USA worksheet. These visual aids enable students to grasp the geography quiz using of the subject. Our map of USA worksheet provides a detailed and clear depiction of state names, major cities, and state capitals, making it a valuable resource for reinforcing knowledge. Fun and Informative US Geography Quiz: Excite your students with a US geography quiz using our ready-to-use templates. With Storyboard That, you can create custom quizzes that challenge and test their knowledge while keeping them motivated and interested. Exploring the Seven Continents: Our worksheets not only cover specific US states but also provide opportunities for students to explore the broader world. Journey with your students through the seven continents, discovering diverse cultures and geographical features along the way.



Interactive Geography Worksheets: Our interactive geography worksheets are carefully crafted to make learning a fun and immersive experience for students. Whether it's identifying state names on a map, practicing latitude and longitude, or learning about major cities, these dynamic resources provide an excellent platform to reinforce knowledge and promote critical thinking. Mastering US State Capitals: With a geography of the United States worksheet, students can master US fifty state capitals in an engaging and memorable way. Our visually appealing materials help students retain information better while enjoying the learning process. Labeled Maps for Easy Understanding: Navigating through geography concepts becomes a breeze with our labeled maps, including the map of the USA worksheet. These visual aids enable students to grasp the geography concepts becomes a breeze with our labeled maps, including the map of the USA worksheet. These visual aids enable students to grasp the geographical layout of the US effortlessly, enhancing their overall understanding of the subject. Our map of USA worksheet provides a detailed and clear depiction of state names, major cities, and state capitals, making it a valuable resource for reinforcing knowledge. Fun and Informative US Geography Quiz: Excite your students with a US geography quiz using our ready-to-use templates.



Our visually appealing materials help students retain information better while enjoying the learning process. Labeled Maps for Easy Understanding: Navigating through geography concepts becomes a breeze with our labeled maps, including the map of the USA worksheet. These visual aids enable students to grasp the geography quiz sing our readteffortlessly, enhancing their overall understanding of the subject. Our map of USA worksheet provides a detailed and clear depiction of state names, major cities, and state capitals, making it a valuable resource for reinforcing knowledge. Fun and Informative US Geography Quiz explore the broader world. Journey with your students through the seven Continents. Our worksheets not only cover specific US states but also provide opportunities for students to explore the broader world. Journey with your students through their directional skills: Developing directional skills: Developing directional skills: Developing directional skills is crucial in geography, and follow routes with confidence. Customizable and Time-Saving Resources: Save valuable time and effort with our customizable resources. At Storyboard That, we offer a diverse array of US geography worksheets spark curicity pages make learning vicual castroom needs, ensuring a seamless integration into your lessons. At Storyboard That, we offer a diverse array of US geography worksheets spark curicity, promote critical thinking, and deepen students' understanding of the nation's diverse landscapes, cities, and regions. Create a State Capital Scorenger Hunt: Divide your students in small groups and provide them with our USA map worksheets in struct them to identify and label the students with gaus stories using our teque the sks, organize a fun scorenger hunt, where each group must locate the state capitals within the classes. Students with we used a date capital score for each landform. Since the showed definent is understanding of the nation's diverse and interpret maps. And story score the state capitals within the classe



Our map of USA worksheet provides a detailed and clear depiction of state names, major cities, and state capitals, making it a valuable resource for reinforcing knowledge. Fun and Informative US Geography Quiz: Excite your students with a US geography quiz using our ready-to-use templates. With Storyboard That, you can create custom quizzes that challenge and test their knowledge while keeping them motivated and interested. Exploring the Seven Continents: Our worksheets not only cover specific US states but also provide opportunities for students to explore the broader world. Journey with your students through the seven continents, discovering diverse cultures and geographical features along the way.



Whether it's identifying state names on a map, practicing latitude and longitude, or learning about major cities, these dynamic resources provide an excellent platform to reinforce knowledge and promote critical thinking. Mastering US State Capitals: With a geography of the United States worksheet, students can master US fifty state capitals in an engaging and memorable way. Our visually appealing materials help students retain information better while enjoying the learning process. Labeled Maps for Easy Understanding: Navigating through geography concepts becomes a breeze with our labeled maps, including the map of the USA worksheet. These visual aids enable students to grasp the geographical layout of the US effortlessly, enhancing their overall understanding of the subject. Our map of USA worksheet provides a detailed and clear depiction of state names, major cities, and state capitals, making it a valuable resource for reinforcing knowledge. Fun and Informative US Geography Quiz: Excite your students with a US geography quiz using our ready-to-use templates. With Storyboard That, you can create custom quizzes that challenge and test their knowledge while keeping them motivated and interests or only cover specific US states but also provide opportunities for students to explore the broader world. Journey with your students through the seven continents: Our worksheets, students will earn to navigate cardinal directional skills: Developing directions, understand map legends, and follow routes with confidence. Customizable and Time-Saving Resources: Save valuable time and effort with our ustomizable resources. Tailor your printable us maps for kids to meet your specific teaching goals and classroom needs, ensuring a seamless integration into your lessons.

At Storyboard That, we offer a diverse array of US geography worksheets that empower teachers to create captivating classroom activities. Our visually compelling materials and activity pages make learning about the United States an enjoyable journey of exploration and discovery for students. From labeling state capitals to planning virtual road trips, our engaging classroom activities using US geography worksheets spark curiosity, promote critical thinking, and deepen students' understanding of the nation's diverse landscapes, cities, and regions. Create a State Capital Scavenger Hunt: Divide your students into small groups and provide them with our USA map worksheets for kids. Instruct them to identify and label the state capitals on the map. Once they have completed the task, organize a fun scavenger hunt, where each group must locate the state capitals. Explore US Landforms with Visual Storytelling: Encourage creativity and critical thinking by assigning students the task of creating visual stories using our blank map of the United States. Instruct them to use different icons and symbols to represent various landforms such as mountains, rivers, and lakes. Students can then present their visual stories using our blank map of the Capital stories using our blank map of US regions through Comprehension Passages: Introduce students to the diversity of US regions. This activity promotes in-depth learning and fosters: a deeper appreciation for the country's cultural and geography and research further. After reading the passages, facilitate a classroom discussion where students in a specific region to read about and research further. After reading the passages, facilitate a classroom discussion where a specific region to read about and research further. After reading the geography may comprehension for the country's cultural and geography and provide. Next, challenge them to plan a virtual road trip, connecting the cities they've identified. Students can use our activity pages to research and note down interesting l

This interactive activity not only reinforces their knowledge of US cities but also sparks curiosity about different travel destinations. Rivers and Mountains Matching Game: Print out our labeled maps of the United States and cut out the names of rivers and mountains separately.

Mix them up and have students match the correct names to their corresponding locations on the map. This interactive game improves geographical recall and familiarizes students with the significant rivers and mountain ranges in the US. With Storyboard That's free geography worksheets, your classroom activities come alive with interactive and engaging learning experiences. From scavenger hunts to visual storytelling, these activities help kids actively explore the geographical diversity of the United States while developing essential skills in comprehension, mapping, and research. Transform your geography lessons into dynamic and captivating experiences, igniting a lifelong love for learning about the incredible country students call home. As you explore the wealth of resources available on Storyboard That, don't miss our versatile worksheet templates that allow you to customize activities tailored to your unique teaching goals. Additionally, for immersive and interactive learning experiences, check out our world geography projects that will inspire your students to delve deeper into global cultures and geography. We have lots of templates to choose from. Take a look at our example for inspiration! Once you do this, you will be directed to the storyboard creator. Be sure to call it something related to the topic so that you can easily find it in the future. This is where you will include directions, specific images, and make any aesthetic changes that you would like. The options are endles! When you are finished, click this button in the lower right hand corner to exit your storyboard. From here you can print, download as a PDF, attach it to an assignment and use it digitally, and more! Happy Creating! Frequently Asked Questions About U.S. Geography worksheets? They are educational resources that focus on teaching students about the geography worksheets come in various formats, such as labeled maps of the fifty states, blank maps, and comprehension passages, providing free printable activities to reinforce studen

These worksheets can be used in a variety of ways to enhance classroom learning. Teachers can incorporate them into lessons as interactive activities, individual assignments, or group projects. From labeling capital cities on blank maps to exploring US regions through comprehension passages, these worksheets cater to different learning styles. How do blank maps of the United States benefit students? Blank maps of the United States are valuable resources that encourage students to actively engage with the geography of America.

By labeling states, capital and major cities, and geographical features on these maps, students develop important map-reading skills and gain a better understanding of the spatial layout of the country. Are there free geography worksheets available?

Yes, Storyboard That offers free geography worksheets that teachers can access and utilize in their classrooms. These free resources provide an excellent opportunity to explore the effectiveness of our educational materials and integrate them seamlessly as you teach. \*(This Will Start a 2-Week Free Trial - No Credit Card Needed) © 2023 - Clever Prototypes, LLC - All rights reserved. StoryboardThat is a trademark of Clever Prototypes, LLC, and Registered in U.S. Patent and Trademark Office Printable 5-page state report project packet. There are spaces for listing capital, area, population, climate, etc. Also has spaces to include a picture of state flag and maps.2nd through 5th GradesAssess student knowledge of the 50 states and capitals. 50 question test includes a mixture of matching, multiple choice, true/false, and other question types.Can you solve these clever state rhyming riddles?Name the States Worksheets